

COMMERCIAL DEVELOPMENT SITE IH-10 AT FM 725 SEGUIN, TEXAS

LOCATION:	The property is located at the southeast corner of IH-10 and FM 725.		
SIZE:	3 Acres		
FRONTAGE:	IH-10:	Approximately 416.73 Ft.	
	FM 725:	Approximately 314.58 Ft.	
UTILITIES:	Electric:	Guadalupe Valley Electric Cooperative indicates they provide service to the site.	
	Water:	Guadalupe Valley Electric Cooperative indicates they provide service to the site.	
	Sewer:	Guadalupe Valley Electric Cooperative indicates they provide service to the site.	
	Gas:	Propane	
	Prospective buyers should retain an independent engineer to verify the location, accessibility and capacity of all utilities.		
ZONING:	Commercial; City of Seguin		
	Prospective buyers should verify the zoning and permitted uses for this property with the appropriate governing authority.		
TOPOGRAPHY:	Property has a very gentle slope.		
FLOOD PLAIN:	Federal Emergency Management Agency maps do not appear to indicate any 100 year flood plain on the site.		
EASEMENTS:	Various Utility Easements. Contact Broker.		



DEED	
RESTRICTIONS:	None of Record.

TRAFFIC COUNT: Most recent State Highway Department traffic count map indicates 42,445 vehicles per day on I.H. 10, just west of FM 725 and 2,577 vehicles per day on FM 725 just south of I.H. 10.

DEMOGRAPHICS:

	3.0 Miles	5.0 Miles	7.0 Miles
Population 2016 Estimate:	6,249	30,905	44,757
5 Year Projection:	6,864	33,274	48,867
Average Household Income	\$70,024	\$60,148	\$63,813

Source: U.S. Bureau of the Census, 2010 Census of Population and Housing. ESRI forecasts for 2016 and 2021.

AREA

DEVELOPMENT: There is a travel center at the northwest corner of the intersection.

POTENTIAL

USES: The property's strategic location and friendly development characteristics make it appealing for a variety of restaurant, retail, convenience store or commercial uses.

INVESTMENT: \$12.00 per SF

COMMENTS: Coast or I.H. 10 coast to coast freeway with high traffic counts, excellent visibility and easy access.

□ Seguin is a very business friendly community.

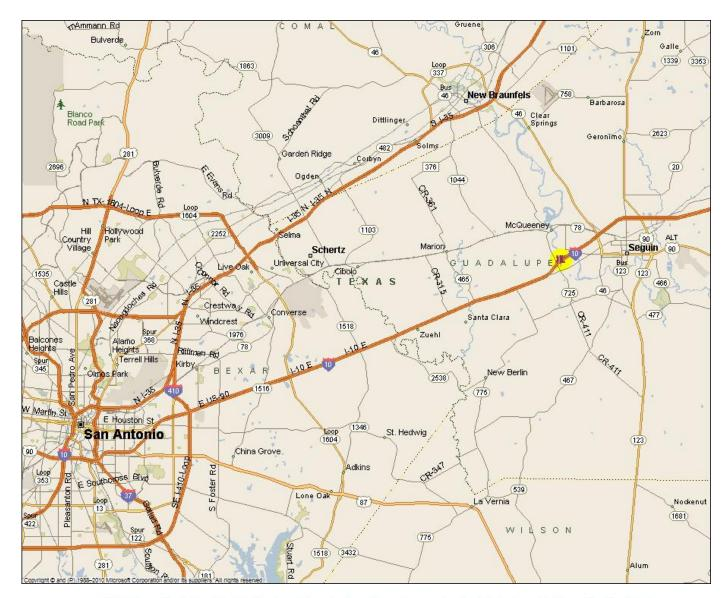
FOR INFORMATION CONTACT: ELDON ROALSON, CCIM OR MATT HOWARD Phone: (210) 496-5800 • Fax: (210) 496-5809 • Email: <u>eldon@roalson.com</u> / <u>mhoward@roalson.com</u>

www.roalson.com



Roalson Interests, Inc. – Real Estate Services

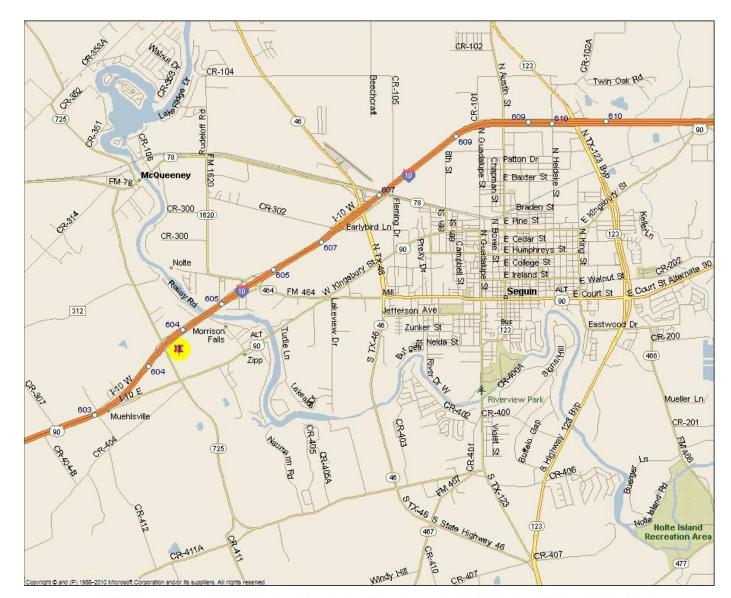
Location Map





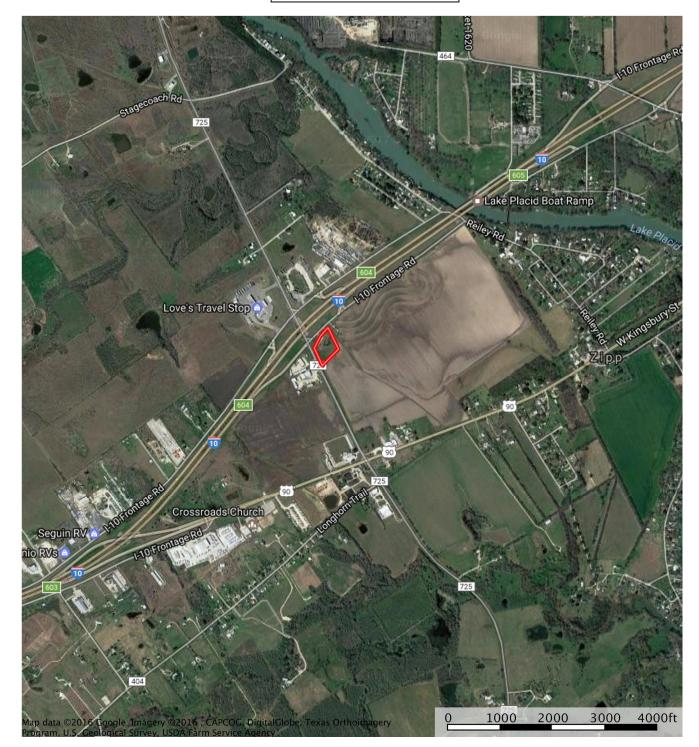
Roalson Interests, Inc. – Real Estate Services

Area Map





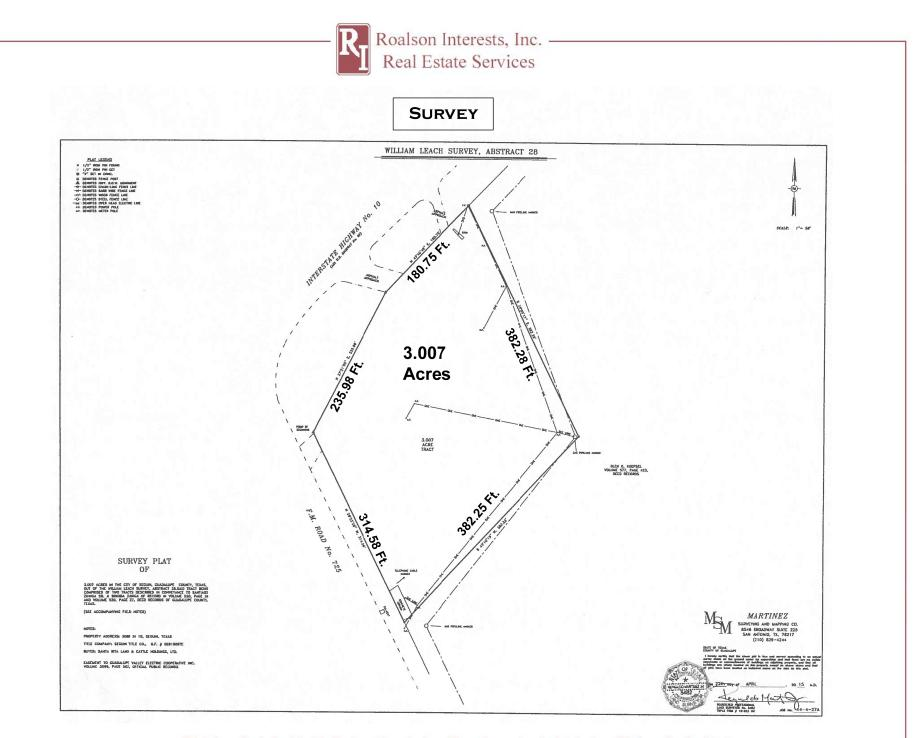
Aerial Map





Aerial Map







DEMOGRAPHIC OVERVIEW

October 18, 2016

9901 W	GOLDEN	LANE
--------	--------	------

	3.0 Miles:	5.0 Miles:	7.0 Miles:
Population			
2010 Census	5,896	29,308	41,713
2016 Estimate	6,249	30,905	44,757
5 Year Projection	6,864	33,274	48,867
Households			
2010 Census	2,053	10,291	14,880
2016 Estimate	2,189	10,829	15,926
5 Year Projection	2,433	11,669	17,374
2016 Population by Race			
White	80.3%	76.7%	78.0%
Black	6.0%	7.7%	6.6%
Asian or Pacific Islander	0.7%	0.7%	0.9%
American Indian	0.5%	0.6%	0.6%
2016 Population by Ethnicity			
Hispanic Origin	43.2%	52.5%	48.6%
2016 Total Housing Units			
Owner-Occupied	1,535	6,657	10,268
Renter-Occupied	654	4,172	5,658
Average Household Size	2.63	2.72	2.71
2016 Household Income			
Income \$ 0 - \$15,000	11.1%	15.8%	14.1%
Income \$ 15,000 - \$24,999	8.3%	12.2%	11.4%
Income \$ 25,000 - \$34,999	10.6%	11.5%	11.0%
Income \$ 35,000 - \$49,999	12.0%	14.0%	13.8%
Income \$ 50,000 - \$74,999	21.5%	18.7%	18.9%
Income \$ 75,000 - \$99,999	17.0%	12.7%	13.7%
Income \$ 100,000 - \$149,999	12.6%	9.3%	10.9%
Income \$ 150,000 - \$199,999	4.4%	3.6%	3.6%
Income \$200,000 +	2.5%	2.1%	2.6%
Average Household Income	\$70,024	\$60,148	\$63,813
Median Household Income	\$56,922	\$45,289	\$49,602
Per Capita Income	\$25,046	\$22,117	\$23,629

Source: U.S. Bureau of the Census, 2010 Census of Population and Housing. ESRI forecasts for 2016 and 2021.

PROPERTY DISCLOSURE STATEMENT

As to the subject property, Roalson Interests, Inc. ("Broker") makes no warranties, representations or guarantees regarding the structural integrity, soundness or suitability, for any purpose, of any improvements which may be located on the property. Furthermore, Broker makes no warranties, representations or guarantees regarding any prior uses of the property or the nature and condition of the property, including, without limitation, (1) the water, soil and geology and the existence of any environmental hazards or conditions thereon (including, but not limited to, the presence of underground storage tanks, asbestos, radon, contaminated soil or hazardous substances), or the property's compliance with any applicable laws rules or regulations regarding such substances; and (2) the compliance of the property or its operation (past, present or future) with any building codes, laws, ordinances or regulations of any government or other body.

Broker does not have the technical expertise to either determine whether any improvements are in compliance with ADA requirements or to advise a principal on the requirements of the ADA. You are advised to contact an attorney, contractor, architect, engineer or other qualified professional of your own choosing to determine to what degree, if at all, ADA impacts the subject property.

Regarding the above items, any potential PURCHASER will rely solely on its own investigation of the property. Any information provided or to be provided, with respect to the property by Broker was obtained from sources deemed reliable but is in no way warranted or guaranteed by Broker. Broker has not made any independent investigation or verification of such information, and does not make any representations as to the accuracy or completeness of such information.

> BROKER: ROALSON INTERESTS, INC. 18618 TUSCANY STONE, SUITE 200 SAN ANTONIO, TEXAS 78258



Information About Brokerage Services



Texas law requires all real estate license holders to give the following information about brokerage services to prospective buyers, tenants, sellers and landlords.

TYPES OF REAL ESTATE LICENSE HOLDERS:

- A BROKER is responsible for all brokerage activities, including acts performed by sales agents sponsored by the broker.
- A SALES AGENT must be sponsored by a broker and works with clients on behalf of the broker.

A BROKER'S MINIMUM DUTIES REQUIRED BY LAW (A client is the person or party that the broker represents):

- Put the interests of the client above all others, including the broker's own interests;
- Inform the client of any material information about the property or transaction received by the broker;
- Answer the client's questions and present any offer to or counter-offer from the client; and
- Treat all parties to a real estate transaction honestly and fairly.

A LICENSE HOLDER CAN REPRESENT A PARTY IN A REAL ESTATE TRANSACTION:

AS AGENT FOR OWNER (SELLER/LANDLORD): The broker becomes the property owner's agent through an agreement with the owner, usually in a written listing to sell or property management agreement. An owner's agent must perform the broker's minimum duties above and must inform the owner of any material information about the property or transaction known by the agent, including information disclosed to the agent or subagent by the buyer or buyer's agent.

AS AGENT FOR BUYER/TENANT: The broker becomes the buyer/tenant's agent by agreeing to represent the buyer, usually through a written representation agreement. A buyer's agent must perform the broker's minimum duties above and must inform the buyer of any material information about the property or transaction known by the agent, including information disclosed to the agent by the seller or seller's agent.

AS AGENT FOR BOTH - **INTERMEDIARY**: To act as an intermediary between the parties the broker must first obtain the written agreement of *each party* to the transaction. The written agreement must state who will pay the broker and, in conspicuous bold or underlined print, set forth the broker's obligations as an intermediary. A broker who acts as an intermediary:

- Must treat all parties to the transaction impartially and fairly;
- May, with the parties' written consent, appoint a different license holder associated with the broker to each party (owner and buyer) to communicate with, provide opinions and advice to, and carry out the instructions of each party to the transaction.
- Must not, unless specifically authorized in writing to do so by the party, disclose:
 - o that the owner will accept a price less than the written asking price;
 - o that the buyer/tenant will pay a price greater than the price submitted in a written offer; and
 - any confidential information or any other information that a party specifically instructs the broker in writing not to disclose, unless required to do so by law.

AS SUBAGENT: A license holder acts as a subagent when aiding a buyer in a transaction without an agreement to represent the buyer. A subagent can assist the buyer but does not represent the buyer and must place the interests of the owner first.

TO AVOID DISPUTES, ALL AGREEMENTS BETWEEN YOU AND A BROKER SHOULD BE IN WRITING AND CLEARLY ESTABLISH:

- The broker's duties and responsibilities to you, and your obligations under the representation agreement.
- Who will pay the broker for services provided to you, when payment will be made and how the payment will be calculated.

LICENSE HOLDER CONTACT INFORMATION: This notice is being provided for information purposes. It does not create an obligation for you to use the broker's services. Please acknowledge receipt of this notice below and retain a copy for your records.

Licensed Broker /Broker Firm Name or Primary Assumed Business Name	License No.	Email	Phone
Designated Broker of Firm	License No.	Email	Phone
Licensed Supervisor of Sales Agent/ Associate	License No.	Email	Phone
Sales Agent/Associate's Name	License No.	Email	Phone
Buyer/Te	nant/Seller/Landlord Initials	Date	_

Information available at www.trec.texas.gov